

- 1 A Message from NatureServe's President
- 2 Measuring Conservation Progress
- 3 Fighting Fire with Science
- 4 Around the NatureServe Network
- 5 NatureServe by the Numbers
- **6** Supporters & Business Partners

NatureServe

2550 South Clark Street, Suite 930, Arlington, VA 22202

A Message from

NatureServe's President

Dear Friends of NatureServe,

I want to thank you for your generous support. I know you are receiving our 2019 Annual Report during the COVID-19 pandemic and hope that you are healthy and safe. During this unprecedented time, we have all learned more about the connection between public health and biodiversity. With this in mind, we should reflect on the countless benefits that healthy ecosystems and rich biodiversity provide us and take action to continue to protect nature. Modern medicine has depended on discoveries from the natural world since the 18th century and we continue to rely on plants and other organisms as sources for healing. Our connection to the natural world is indeed precious. With your continued support, NatureServe will continue to protect our planet's biodiversity and thereby promote our shared health and well-being.

For those of us working in conservation, the news can be depressing at times. The more we learn, the worse the threats to biodiversity seem to get, including climate change, habitat degradation, and invasive species. The obstacles to saving native species from extinction and preserving ecosystems keep growing.

But at NatureServe, we are eternal optimists. We see opportunities to bring together data, science, and technology to help solve one of the most important environmental challenges of our time, the mass extinction of untold numbers of species. That's why we develop the information, tools, and expertise needed to change the trajectory of extinction and the loss of ecosystems.

In 2019, NatureServe released iMapInvasives, a new mobileenabled tool developed in collaboration with our Network partners, which is being used across the country to help find, identify, and manage invasive species, one of the greatest threats to biodiversity, human health, and economic prosperity.

Also last year, we released the findings of our Map of Biodiversity Importance, a huge undertaking involving partners from across our Network. This effort utilized the latest in machine learning with on-the-ground science to create predictive models of suitable habitat for the most endangered species in the United States. These models provide unparalleled information on where the most at-risk species are likely found, and the maps created from them can point the way to strategies for preventing extinction. By giving us more accurate information on where species may be, these models also give us more information needed to reduce conflict in conservation.

As nature's tech firm, NatureServe works at the cutting edge of science and technology to support decision-making in conservation. We have deep relationships with some of the biggest technology companies on the planet, all of whom want to bring their technology to bear on solutions for saving species and ecosystems. Amazon Web Services, Microsoft, SAS, and Esri have all made large investments in NatureServe, and big announcements about the outcomes of these relationships are coming soon.

NatureServe is driven by three key questions—what is it? where is it? and how is it doing?—which allow us to address a crucial fourth question—what can we do to help? One of the tools most used by our partners to find answers to these questions is NatureServe Explorer, the web-based access point to our data on the nearly 100,000 species and ecosystems we track. With support from several donors, including Environment and Climate Change Canada, we have just relaunched Explorer with the newest techno-wizardry in the background that allows users to find exactly the information they seek.

Despite the existential crises around us, I am so excited to be at NatureServe at this critical time for the organization. With so many great things happening here, I encourage you to subscribe to our electronic updates, visit our website often, and donate to NatureServe to help us help the planet.

Jean Tokn

Sean O'Brien, Ph.D. President & CFO



Board of Directors

James Brumm, Chair Nicole Firlotte, Vice Chair Sabra Tonn, Vice Chair Sayles Braga, Treasurer Jane Breckinridge, Secretary DJ Evans*

Carolyn Hendricks J. Douglas Ripley* Lucas Joppa **Urban Lehner** Bryce Maxell** Steven P. Quarles **Dick Raines***

Alberto Székelv John Trezise Carlos Zambrana-Torrelio

Strategic Advisors Council

Tracy Austin Sherry Huber Martha Boudreau Ed Kfoury Jack Dangermond Gary Knight Jim Geringer Mary Ann Lawler Andrew Kaiser Thomas E. Lovejoy **Larry Master** Paul Hagen

Nancy Mathews Kimberly Nelson Christopher Parker Rick Ridgeway Tom Smith Nancy Weiss

Jonathan Wilfong Carol Wise

About the Cover: Trillium georgianum was selected to honor the memory of Tom Patrick, the Georgia Wildlife Conservation Section's first botanist and the foremost expert on the Trillium species of Georgia. As an integral member of the NatureServe Network, Tom had an unwavering commitment to the conservation of native plants and ecosystems. Trillium species are iconic wildflowers of spring, and while many are common, some, like T. georgianum, are at risk. The name Trillium is derived from the numerous "threes" the genus exhibits: three leaves, three sepals, and three petals. Look for updated conservation information on all North American Trillium species in NatureServe Explorer. Cover photo by Jim Fowler; Georgia Dwarf Trillium (Trillium georgianum), NatureServe Global Status: Critically Imperiled (G1).

Measuring Conservation Progress



Vicuña (Vicugna vicugna). Photo by Walter Wust, ACCA-Conservación Amazónica.

Last year, in collaboration with the UN Environment World Conservation Monitoring Centre and the global Biodiversity Indicators Partnership (BIP), NatureServe launched the BIP Dashboard, a game-changing, interactive online tool that visualizes trends over time in critical indicators of biodiversity and ecosystem health.

Indicators, evidence-based measurements, allow us to assess the health and integrity of biodiversity and identify trends across time and space. For many years, NatureServe's Biodiversity Indicators Program has advised users at multiple levels—from global policy forums such as the Convention on Biological Diversity, to national and regional governments, to organizations working at a local scale—on how best to use datadriven, scientific indicators to measure toward milestones and targets.

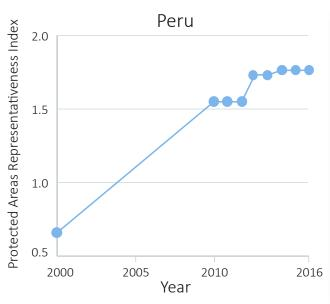
Unfortunately, a recent United Nations report concluded that we are not yet on track to meet the biodiversity goals for conserving nature and achieving sustainability set for 2020 and beyond.

The BIP Dashboard is being actively used by policy-makers around the world to adjust course to meet those goals. The Dashboard provides a central access point to trustworthy, scalable biodiversity data that is used to track and report on national and global progress. Using the latest advances in information technology and data visualization, the Dashboard's dynamic map allows users to customize indicator visualizations any scale—globally, nationally, within specific watersheds—with the click of a button. Users can export data and graphs for reporting under multilateral environmental agreements Convention on Biological Diversity. In fact, many nations used the Dashboard last year to help prepare their national status reports to the Convention.

Indicators included in the BIP Dashboard help us measure, monitor, and predict pressures or threats to biodiversity and ecosystem health. They also inform and evaluate our conservation efforts and measure the benefits of those actions to human communities. The Protected Area Representativeness Index, for example, measures the degree to which a protected area adequately encompasses the full diversity of habitats and ecosystems in a given region, helping planners select new proposed areas or modify the borders of existing ones. The trend line graph below shows that between 2000 and 2016, Peru greatly improved the degree to which its protected areas represent the nation's biodiversity, with the largest gains in 2010 and 2012. The finer-scale country map shows which areas have contributed most to those improvements, and the regional map compares Peru's progress to other countries.

Also in the past year, NatureServe began working with partners in Southeast Asia and the Tropical Andes to apply our visualization tools and technology to create new dashboards for these regions. These dashboards help decision-makers visualize trends and achievements in user-friendly formats to facilitate more forward-looking, responsible conservation action.

2020 promises to be a busy and exciting year for the Biodiversity Indicators Program. We have extended our partnership with the World Conservation Monitoring Centre and are working to develop a new global Target Tracker that will equip policy-makers with information about the latest trends and emerging issues to inform more effective and timely conservation action. The Target Tracker will directly serve the next phase of the Convention on Biological Diversity, transforming the current backward-looking reporting and assessment process to a continuous, forward-looking process that improves transparency and produces better outcomes for biodiversity.





The BIP Dashboard offers users many options for visualizing a given indicator. Both the graph and the map above depict change in the Protected Area Representativeness Index, which measures the degree to which protected lands represent the biodiversity of a region. The graph shows change over time for the country of Peru, while the map compares improvements in different areas. Darker blues indicate greater improvements, showing that Peru has had the greatest gains in the region. The inset map shows that within Peru, the greatest gains have been in the Andes and Amazon rainforest, areas rich in biodiversity. Data source: Commonwealth Scientific and Industrial Research Organisation.



Photo by Carlos Pinto, Fundación Amigos de la Naturaleza.

In 2019, unusually severe forest fires raged around the world, destroying natural landscapes and nearby human and wildlife communities in catastrophic blazes. Media reports about record-breaking fires in California, Australia, and the Amazon analyzed the human-induced and natural causes of these events, drawing attention to the negative effects of both climate change and deforestation on ecosystems vital to sustaining biodiversity and humanity. Less widely reported were the devastating fires that consumed millions of acres of vegetation in Bolivia, a megadiverse country with some of the most extensive tropical forests in the world. NatureServe Network program Fundación Amigos de la Naturaleza (FAN) works in Bolivia to monitor and prevent forest fires and deforestation in some of the world's most overlooked, biodiversity-rich ecosystems.

Since 2011, FAN has utilized its SATRIFO (Monitoring and Early Alert System for Forest Fire Risks) program to monitor and report on forest fires in Bolivia, providing local stakeholders with information about active fires, imminent risks, and historical trends. "At FAN, we decided to make our science more relevant to society by providing local communities with interactive maps and reports that are updated daily through a free web-based application, allowing them to make more informed decisions about prevention, control, and response," Natalia Calderón, Executive Director of FAN. The SATRIFO program focuses on fire monitoring and prevention, using a combination of remotely sensed data, climate and ecological data, and state-of-the-art statistical models to predict which areas are most prone to fire.

In 2019, FAN reported that an area equivalent to the state of West Virginia (15.8 million acres) burned in Bolivia, nearly double the annual average. Although fires set by humans to clear land for agriculture and manage pasturelands have been common in Bolivia for decades, a perfect storm of factors converged last year to intensify the destruction. Unusually dry conditions resulting from cyclical weather patterns and exacerbated by climate change made large swaths of degraded, vulnerable vegetation into tinderboxes. Recent national policies and high demand from foreign economies incentivized expansion of the agricultural frontier, which increased the use of slash and burn techniques to clear land. In combination, these factors created not just more fires, but hotter, more extensive fires that burned out of control.

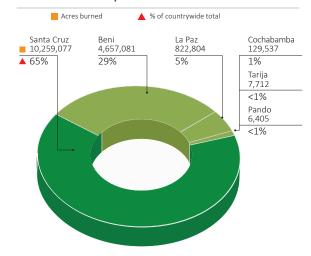
The region most affected in 2019 was Santa Cruz, where 65% of Bolivia's burned acreage was concentrated. Santa Cruz is home to the world's most extensive and best preserved tropical dry forest, the Chiquitania, an ecosystem that supports as much biodiversity as the Amazon but is much less understood. Many of the 4,000 plant and 1,600 animal species known from the Chiquitania are endemic to the region, and scientists are only beginning to understand and identify them. Over 2 million animals perished in last year's Chiquitania fires, including endangered


maned wolves, big cats like jaguars, ocelots, and pumas, as well as giant anteaters, otters, and armadillos. The damage caused to this unique ecosystem by the 2019 fires highlights the importance of FAN's work to establish protected areas in Santa Cruz, where activities like cattle ranching, soy farming, and logging are driving deforestation and fires.

Through its community monitoring and fire response program, FAN works with Bolivia's communities to promote best practices for fire prevention, monitoring, and response. The SATRIFO early alert system disseminates data to communities about imminent fire risks to prevent new fires. Local community leaders use this information to coordinate and plan the controlled burns vital to their agricultural livelihoods in an environmentally responsible way. FAN's efforts have not only increased community involvement, engagement, and understanding of fire risks, but have empowered communities to invest in solutions that balance the economic needs of ranchers and farmers with the preservation of Bolivia's unique biodiversity.

"At NatureServe, we are working to replicate these efforts in other regions by helping FAN share its experience and by building the human capital that will strengthen the network and ensure progress toward a more sustainable world," said Dr. Miguel Fernandez, Director of NatureServe's Latin America and Caribbean Programs.

Area Burned by Jurisdiction





The area affected by fires in Santa Cruz in 2019 was the largest on record.

Santa Cruz, home to the Chiquitania tropical dry forest, experienced record-breaking fires in 2019. Fires affected 10.3 million acres of land, almost three times the annual average in that jurisdiction. Of the total acreage burned in Bolivia, 65% was in Santa Cruz. Figure source: Fundación Amigos de la Naturaleza.

Around the NatureServe Network



The Oregon Biodiversity Information Center, Montana Natural Heritage Program, Colorado Natural Heritage Program, and NatureServe ecologists collected data on vegetation and soils for the Bureau of Land Management (BLM) Assessment, Inventory, and Monitoring program. The NatureServe team collected data in northeastern California from 100 sample plots established to monitor fuel loads and post-wildfire vegetation response. These data help BLM understand vegetation condition and make better decisions to conserve biodiversity on its lands. Fieldwork will continue through 2022.

Photo by Patrick McIntyre, NatureServe.



NatureServe coordinated the formation of the Americas-BON, a new regional arm of the Group on Earth Observations Biodiversity Observation Network (GEO BON). GEO BON is a global leader working to improve the availability of biodiversity data to decision-makers in support of policy, and the Americas-BON will work collaboratively to facilitate data alignment between national and global efforts to improve outcomes for biodiversity worldwide. Director of Latin America and the Caribbean (LAC) Programs Dr. Miguel Fernandez and board member and LAC Section Council member Dr. Carlos Zambrana-Torrelio organized the coalition of governmental agencies, universities and research institutes, and nongovernmental organizations in 23 countries across the Americas.

Photo by Conservación Amazónica-ACCA.



The **Office of Kentucky Nature Preserves**, together with several partners, collaborated to conserve the state's rarest orchids, including the southern lady's-slipper (*Cypripedium kentuckiense*), white fringeless orchid (*Platanthera integrilabia*), rose pogonia (*Pogonia ophioglossoides*), and small white lady's-slipper (*Cypripedium candidum*). Conservation actions included seed banking, genetic analysis, and mycorrhizal research to support propagation, with the ultimate goal of reintroduction into suitable habitat. These activities are key to safeguarding Kentucky's 43 orchid species, particularly since 30 species are of conservation concern at the global, national, or state level.

Southern Lady's-Slipper (*Cypripedium kentuckiense*), NatureServe Global Status: Vulnerable (G3). Photo by Orchi.



Scientists from the Montana Natural Heritage Program, Natural Heritage New Mexico, and Nevada Natural Heritage Program coauthored a paper in Nature Climate Change on the factors that allow local populations of the American pika (Ochotona princeps) to adapt to climate change. Using NatureServe Network data on the locations of pika populations, the authors found that local geographical context is more important than genetic lineage in predicting responses to climate change—a surprising result because scientists usually invoke genetics to explain variation among populations.

American Pika (*Ochotona princeps*), NatureServe Global Status: Secure (G5). Photo by Frédéric Dulude-de Broin.



To help prevent their extinction, the **Wisconsin Natural Heritage Program** worked to establish new populations of rare plants and augment or reestablish existing ones. They collected seeds from wild populations of three species listed as threatened under the Endangered Species Act, and then planted the seedlings at new or former sites. To increase genetic diversity, botanists hand-pollinated species such as the eastern prairie white-fringed orchid (*Platanthera leucophaea*) that suffer from inbreeding depression. The program also established a statewide citizen science initiative aimed at collecting data on rare plants. Most volunteers revisit known occurrences of rare species on public lands, but lucky volunteers have also discovered new populations.

Eastern Prairie White-Fringed Orchid (*Platanthera leucophaea*), NatureServe Global Status: Imperiled (G2). Photo by Joshua Mayer.



NatureServe, Atlantic Canada Conservation Data Centre, New York Natural Heritage Program, Vermont Natural Heritage Inventory, and Maine Department of Inland Fisheries and Wildlife began to assess the conservation status of hundreds of Northeastern flower flies (family Syrphidae), important pollinators of native plants in eastern and northern forests and boreal tundra. Pictured at left is the black haireye (*Psilota klymkoi*), a newly described flower fly species that in 2019 was named for Atlantic Canada zoologist John Klymko, who first suggested it was a new species.

Black Haireye (*Psilota klymkoi*), NatureServe Global Status: Not Ranked (GNR). Photo by John Klymko, Atlantic Canada Conservation Data Centre.



The **California Natural Diversity Database** released a new management framework for its Spotted Owl Observations Database, which tracks both the Northern spotted owl (*Strix occidentalis caurina*), a federally threatened species, and the California spotted owl (*Strix occidentalis occidentalis*), a California Species of Special Concern. In 2019, they updated 1,200 spotted owl sites and 200 activity centers based on new field data, and added another 9,000 spotted owl records to the database. These data increase our understanding of spotted owl distributions and inform environmental reviews of timber harvest and management plans that might impact the species.

Northern Spotted Owl (*Strix occidentalis caurina*), NatureServe Global Status: Vulnerable (T3). Photo by Emily Brouwer, National Park Service.

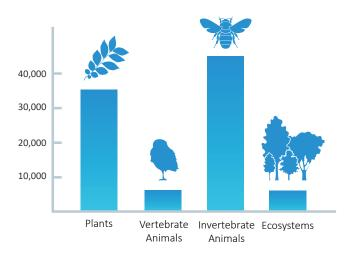
NatureServe by the Numbers

When it comes to protecting our natural heritage, knowing is half the battle. This is why the NatureServe Network is driven to answer three major questions: What is it? Where is it? How is it doing? NatureServe Explorer, our online guide to species and ecosystems, contains nearly 50 years of biodiversity information making us uniquely qualified to answer these critical questions.



92,887

Tracked Species and Ecosystems

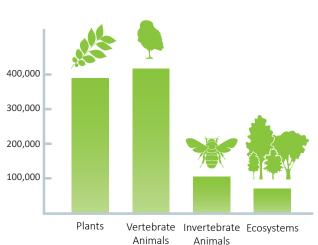


Before any conservation action can be taken, we first need to know what we are trying to protect. The NatureServe Network maintains records on North American plants, vertebrates, and invertebrates like pollinators and freshwater mussels. Our ecologists also measure and track the health of ecosystems; the finest-scale ecosystem, called the "association," is shown here.

Where is it?

976,493

Documented Locations




This second question is crucial for identifying where protection and management actions are needed to benefit biodiversity. Expert NatureServe Network scientists—over 1,000 in all-document precise locations of tracked species and ecosystems. Conserving these locations assures the continued survival of critical landscapes and their inhabitants.

How is it doing?

32%, 40%, 55%

Percentage of Plants, Animals, and Ecosystems at Risk



NatureServe assigns global conservation status ranks to species and ecosystems using a five-point scale from critically imperiled (G1) to secure (G5). This analysis, which includes comprehensively assessed species groups only, shows that alarming numbers of plants, animals, and ecosystems are classified as 'at-risk' (GH, G1, G2, G3).

25% \$2,347,100

19% \$1,844,800

\$2,280,400

\$716.100

\$388,100

24%

7%

Financials

Revenue

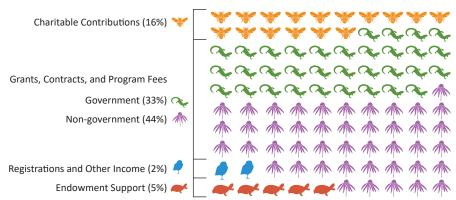
Charitable Contributions* Grants, Contracts, and Program Fees Government Non-government Registrations and Other Income**

Endowment Support Total Operating Revenue

33% \$2,974,700 \$4,011,000 \$194,800 \$442.300 \$9,112,500

16% \$1,489,700

*Charitable contributions include individual donors, corporate sponsors, and grants from foundations **Other income includes membership dues, rental income, investment income, and royalties

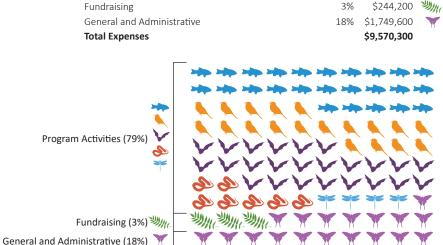


Expenses

Program Activities

Scientific Data and Methods Technology Research and Development Conservation Products and Services Network Capacity Building Program Development

Fundraising



NatureServe

Supporters & Business Partners July 1, 2018-December 31, 2019

Individuals

Deborah Albert Gail & Kenneth Albert Cliff Alton & Molly Dougherty Craig Anderson

Mary & Michael Andrews

Anonymous Calvert & Ted Armbrecht

Rachel Ascher John Bacone Elka Bakalova Iveta Bakalova Madge Baker

Douglas Barker & Sam Kilpatrick

Michael Batcher

Jo Ann Baumgartner & Sam

Earnshaw

Nancy & Rainer Beeuwkes

Allen Belden Deborah Berman Susan Bernstein Pegi Bevins Brian Borzenski Sayles Braga Jane Breckinridge Nancy Breden Mark Brodkey Jim & Yuko Brumm Brian Cannon **Christopher Carlson**

Sarah Carr

Stephen & Susan Chaplin Allen & Nancy Chartier

Ruiwu Chen Bruce Clark Teresa Clark Susan Clayton Celeste Cobena Nicholas Conrad Carmen Converse **Edwin Crist**

Carol & Wayne Crochet Nicole & Stephen Crochet Mary & Richard Crouch

Kenneth Crowell

Henry & Martha Cruciani

Renee Dagseth

Robert Dana & Mary Radford

Lynn Davidson Gwen & Kevin Davis Joyce Davis Patricia De Angelis Molly Docherty Charles Dodge Glenn & Karen Doshay Vicky Doyle-Freund Barbara Driscoll Glenna Eaves

Kurt Eckerstrom James Egenrieder

George & Rita Fenwick

David Ferrell Nicole Firlotte Cary Floyd

Carol Foster & Gary Waldron

Anne Frances Jerry & Phyllis Franklin Joy Gaddy

Lydia Garvey

Daniel Gavin & Melanie Konradi

John & Kathy Goodin Ben Goodkind David Govoni

Allison Gratz Noah Greenwald Paul Grimshaw

Paul Hagen Benjamin Hammett Ronald Hellmich

Carolyn & Steven Hendricks

Robert Henricks John Heyel

Patrick Higgins & Caitlin Evans

Higgins Robert Hoguet III Phillip Hoose Sherry Huber David Inouve Janet Irwin Nicole Iturralde Robin Jacobs Frances James Jessie Jonas Lucas Joppa

Daniel Jordan & Rachel Simmons Andrew Kaiser & Annmarie

Allison Kenlan Brian Klatt

Celeste & Robert Kling

John Klinger Karen Kohanowich Lisa Kruse Ery Largay Mary Ann Lawler Michael Lee Robert Leggett Urban Lehner

David & Evelyne Lennette

Gigi Lodge Thomas Lovejoy Deborah Lucas J. Christopher Ludwig Julie Lundgren Frank & Gigi Lyons lames Lyons

RhonnaLeigh MacKnight Aaron Marcus Nury Marquez Larry Master Jennifer Mattson Bryce Maxell David Mayo John & Lucille Mayo Katharine McCarthy Kathy & Paul McCue Macailagh McCue

Michael McCullough Jr. Barbara McFadyen Hervey McIver Frank McLean Jason McNees Patricia Mehlhop Brighid Milan Julie Moore

Diana Morse Rob Mrowka Deirdre Neilen James Nelson Kimberly Nelson

Misty Nelson Barbara Newmeyer Carl Nordman Annie Novak Anne O'Brien Charles & Molly O'Brien Michael O'Brien & Karen Peabody O'Brien

Gordon Orians Margaret Ormes

Lauren Parren Cary & David Paynter

Bob Popp Milo Pyne Steven P. Quarles Robert Rainer Chase Raines

Richard & Nancy Raines Donna Reynolds

Wayne Richter & Monica Raveret Richter

J. Douglas & Arlene Ripley Paul Robie & Karen Young Derrick & Julia Robinson Gordon Rodda & Renee Rondeau Charles Roe

Mary Russo John & Virginia Sall Konrad Peter Schmidt Richard Schneider Steve Schoenig

Andrew & Loring Schwarz

Cameron Scott Lori Scott Steve Sellers Ravi Shankar Henry & Peggy Sharpe David & Anne Shemenski Lawrence Smith **Thomas Smith** Doug Smith Regan Smyth

Catherine & Stephen Snow

Richard Sobel Rob Solomon

John & Mary Lew Sponski

Sarah Stallings Wendy Stasen

John & Sheila Steffenson

Janet Stein Robert Stevenson Catherine & Chris Stroup Hannah Sukonick Hilary Swain Jil Swearingen Jacqueline Swift Sabra Tonn

Christopher Tracey Linh Tran John Trezise Nancy Vehrs Betsy Von Holle **Betsy Vorce** James Voss

J. Scott & Cameron Vowell

Jeffrey Wagner David & Marvalee Wake Nathan Walker

Whitney Weber Georgia Welles Cornelia White Brenda Wichmann

Jonathan Wilfong Jr. & Wendy

Baker Irvine Wilson Loretta Wilson Colin Winkler **David Withers**

Dottie & Kenneth Woodcock Erik & Elizabeth Woodworth

Henry Woolsey Jianyu Wu **Bruce Young** Jean Young

Foundations & Nonprofits

American Forest Foundation Appalachian Trail Conservancy Bat Conservation International Inc. **Botanic Gardens Conservation** International

Burton & Maud Goldfield Family Foundation

Carroll Petrie Foundation Center for Biological Diversity Chesapeake Conservancy **Conservation Innovation Center** EarthShare

Environmental Defense Fund

Golden Gate National Parks Conservancy Gulf of Mexico Alliance

Helen Clay Frick Foundation International League of Conservation **Photographers**

International Union for Conservation of Nature

John D. and Catherine T. MacArthur Foundation

Langar Foundation

Mitsubishi Corporation Foundation for the Americas

Mt. Cuba Center, Inc. National Council for Air & Stream

Improvement, Inc.

National Fish and Wildlife Foundation Nature Saskatchewan

New River Conservancy Open Space Institute

Regina Bauer Frankenberg

Royal Aal al-Bayt Institute for Islamic

Thought Sarah K. de Coizart TENTH Perpetual

Charitable Trust

Save the Redwoods League Schwarz Family Gift Fund Sustainable Forestry Initiative The Curtis & Edith Munson

Foundation

The Ecological Society of America The Nature Conservancy The Research Foundation for The State University of New York

TisBest Philanthropy TOSA Foundation

Western Pennsylvania Conservancy Wildlife Conservation Society World Conservation Monitoring Centre

World Wildlife Fund

Government Entities

Arizona Game and Fish Department **Environment and Climate Change**

Georgia Department of Natural Resources

Government of the Northwest

Inter-American Development Bank Iowa Department of Natural Resources

Kentucky State Nature Preserves Commission

New Jersey Department of

Maryland Environmental Trust Missouri Department of Conservation Nebraska Game & Parks Commission New Hampshire Department of Natural & Cultural Resources

Environmental Protection North Carolina Wildlife Resources Commission

Pennsylvania Bureau of Forestry Pennsylvania Game Commission South Dakota Department of Game, Fish, and Parks

Texas Parks & Wildlife Department TVA Natural Resources Compliance **Programs**

U.S. Army Corps of Engineers

U.S. Bureau of Land Management

U.S. Department of Defense U.S. Fish and Wildlife Service

U.S. Forest Service

U.S. Geological Survey U.S. National Oceanic and

Atmospheric Administration U.S. National Park Service Virginia Department of

Conservation & Recreation Washington State Department of Natural Resources

Corporations & Universities

Alberta Tourism, Parks and Recreation

Amazon Web Services AmazonSmile

Barr Engineering

Chevron Cornell University

Definitive Logic

DNV GL **Drax Biomass**

Duke Energy

EDF Renewables

Environmental Solutions &

Enviva

Fsri

ExxonMobil

FIFRA Endangered Species Task

Florida State University **Gage Cartographics**

GHD Group

Google GreenWood Resources

Hancock Natural Resource Group

MGA Microsoft

Network for Good North Carolina State University

ONEOK Oregon State University Plus Delta Partners

Rayonier

Shippensburg University of

Pennsylvania Sierra Pacific Industries

Skytec Syngenta

The Building People

Tobi.com Trent University

University of New Mexico University of North Carolina at

Chapel Hill

Virginia Military Institute Waterborne Environmental Weyerhaeuser

NatureServe recognizes those who have left charitable bequests, established charitable trusts, or used other forms of planned giving to support our work. To learn more about the NatureServe Heritage Circle, which honors those who have made this commitment, please visit www.natureserve.org/support-us/planned-giving.



NatureServe